

Legend

• Pedestrian crossing

New / upgraded crossing

Existing paths

- Shared cycle path
- Other
- New / upgraded paths
- Off-road separated cycle path

Gantalle Road

Byron Street

- On-road separated cycle path
- --- On-road cycle lane
- ----- Mixed traffic
- --- Shared path

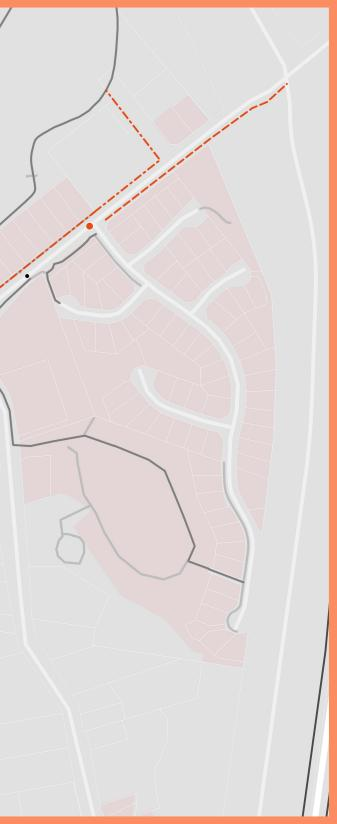
Land uses

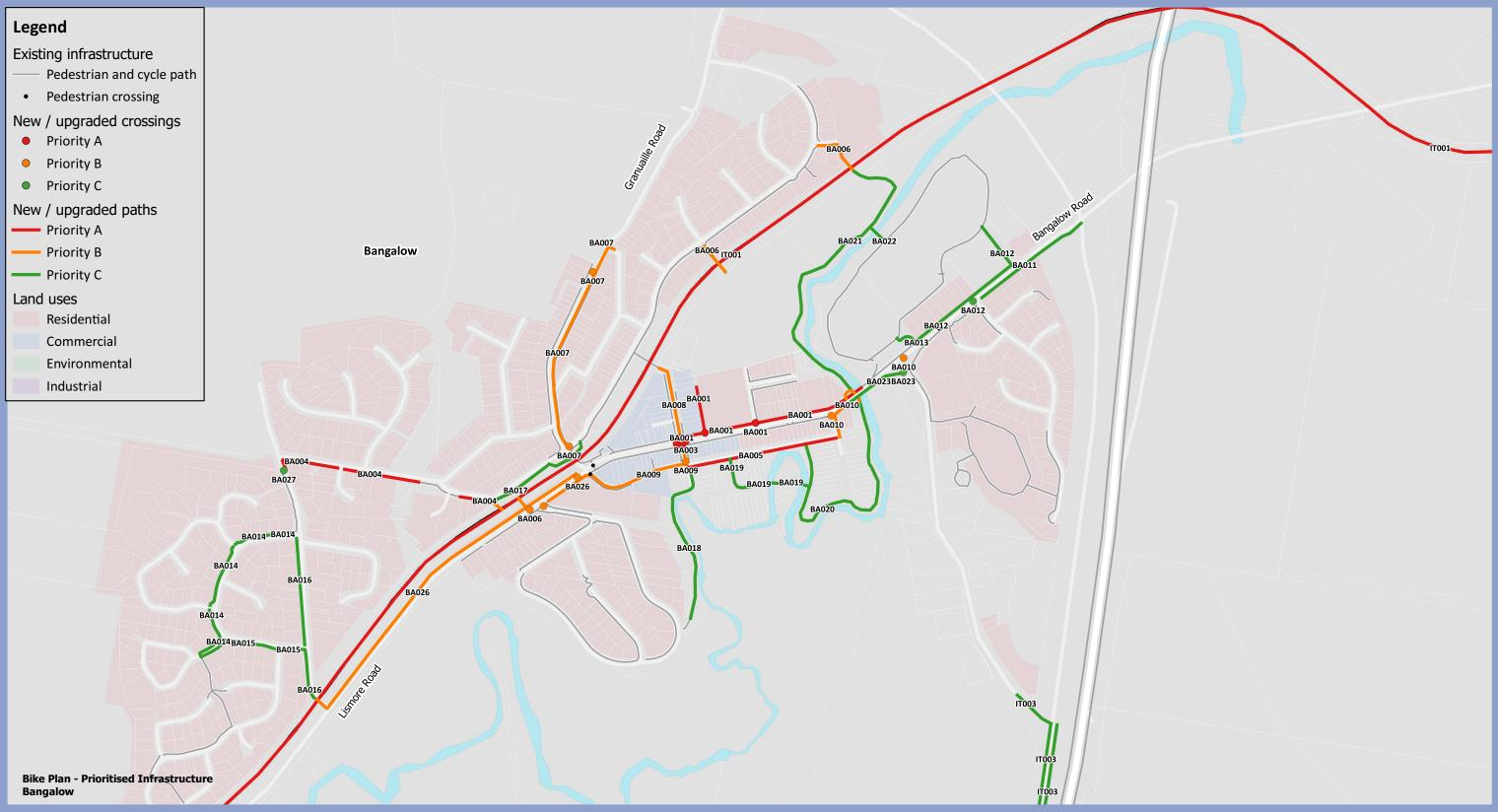
- Residential
- Commercial
- Environmental

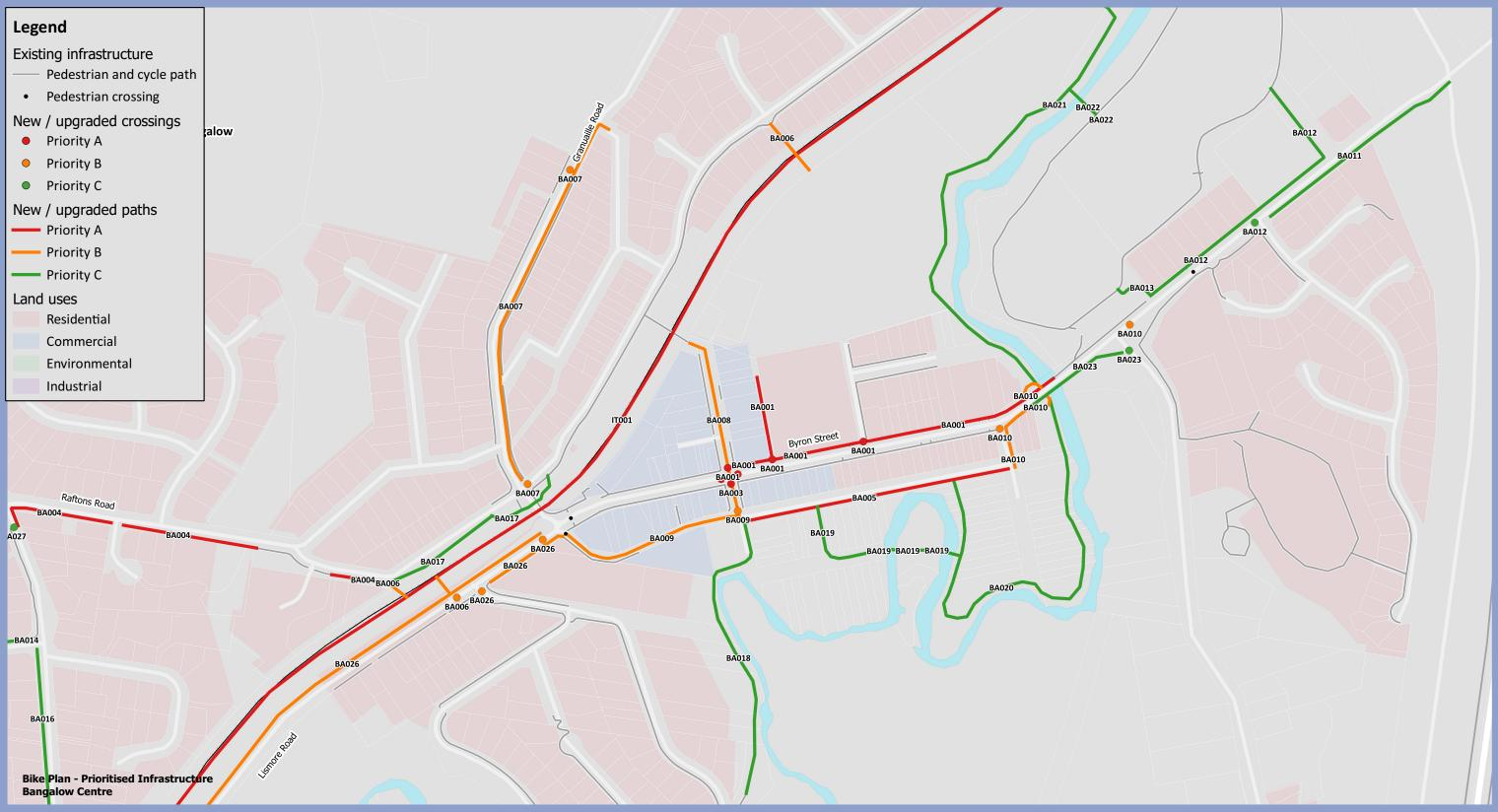
Raftons Road

Industrial

Lishore Pos







Works Package ID	Location	Description	Priority	Works in PAMP?	Estimated Cost
BA001	Bangalow	Upgrade 380m of existing footpath to shared path on northern side of Byron Street between Byron Creek and Station Street. Construct 100m of mixed traffic (shared zone) on Station Lane north from Byron Street. Construct new crossings on the northern legs of the Byron Street/Market Street intersection and the Byron Street/Station Street intersection	A	Partial	\$460,000
BA003	Bangalow	Construct new crossings on eastern and southern legs and upgrade existing crossing on the western leg of the Byron Street/Station Street intersection	А	No	\$45,000
BA004	Bangalow	Construct 370m of new shared path on southern side of Raftons Road from multi use corridor access to Rifle Range Road	A	Yes	\$220,800
BA005	Bangalow	Construct 320m of new shared path on southern side of Deacon Street between Station Street and Ashton Street	А	Yes	\$190,200
BA006	Bangalow	Construct 30m of new shared path on southern side of Corlis Crescent between multi use corridor and Rankin Drive, 70m of new shared path from Bangalow Showgrounds to Rankin Drive, 25m of new shared path from multi use corridor to Bangalow Road near Robinson Street and 30m of new shared path from multi use corridor to Raftons Road/Leslie Street. Construct new crossing on Lismore Road near Robinson Street	В	Partial	\$154,200
BA007	Bangalow	Construct 450m of new on-road separated cycle path (two-way) on eastern side of Granuaille Road. Construct 10m of new shared path between Granuaille Road and Campbell Street. Construct new crossing on the eastern leg of the Granuaille Road/Leslie Street intersection and new crossing across Granuaille Road	В	Partial	\$171,000
BA008	Bangalow	Construct 220m of mixed traffic (cycle street) on Station Street between multi use corridor and Deacon Street	В	No	\$65,700
BA009	Bangalow	Construct 220m of mixed traffic (cycle street) on Deacon Street between Lismore Road and Station Street. Construct new crossing on northern leg of Lismore Road/Station Street intersection	В	No	\$80,700
BA010	Bangalow	Construct 90m of new shared path on eastern and southern sides of Ashton Street and Bangalow Road north of Deacon Street. Construct 35m of new shared path on southern side of Bangalow Road as underpass of Bangalow Road. Construct 35m of new shared path on northern side of Bangalow Road as underpass of Bangalow Road. Construct new crossing on the eastern leg of the Byron Street/Ballina Road intersection and on the southern leg of the Byron Street/Ashton Street intersection	В	Partial	\$140,400
BA011	Bangalow	Construct 260m of new on-road cycle lane (one-way) on southern side of Bangalow Road west from Blackwood Crescent	С	No	\$65,750

Works Package ID	Location	Description	Priority	Works in PAMP?	Estimated Cost
BA012	Bangalow	Construct 200m of new shared path on northern side of Bangalow Road from Blackwood Crescent to existing recreational path at Bangalow sports fields. Upgrade 165m of existing footpath to shared path on northern side of Bangalow Road from Blackwood Crescent to existing vehicle entrance to Bangalow sports fields. Construct new crossing on western leg of Bangalow Road/Blackwood Crescent intersection	С	Partial	\$216,400
BA013	Bangalow	Upgrade 50m of existing footpath to shared path on eastern side of existing vehicle entrance to Bangalow sports fields	С	Yes	\$23,000
BA014	Bangalow	Upgrade 380m of existing footpath to shared path on northern/western side of Sansom Street from Rifle Range Road to Tristania Street	С	Yes	\$189,500
BA015	Bangalow	Construct 240m of new shared path on southern side of Tristania Street from intersection with existing path to Rifle Range Road	С	Yes	\$144,000
BA016	Bangalow	Construct 225m of new shared path on western side of Rifle Range Road between Sansom Street and Tristania Street. Upgrade 95m of existing footpath to shared path on western side of Rifle Range Road between Tristania Street and Lismore Road	С	Yes	\$183,000
BA017	Bangalow	Upgrade 95m of existing footpath to shared path from proposed new shared path on southern side of Leslie Street west of Granuaille Road intersection and existing footpath on Leslie Street east of Granuaille Road intersection. Construct 145m of new shared path on southern side of Leslie Street east from Raftons Road shared path	C	Yes	\$135,600
BA018	Bangalow	Construct 360m of new shared path along Byron Creek between Deacon Street (Station Street access) and existing path from Charlotte Street	С	Yes	\$216,000
BA019	Bangalow	Construct 215m of new shared path (including two bridges) across Byron Creek between Deacon Street and new shared path	С	Yes	\$5,895,400
BA020	Bangalow	Construct 580m of new shared path along Byron Creek between Deacon Street and west of Byron Creek bridge	С	Yes	\$348,000
BA021	Bangalow	Construct 685m of new shared path along Byron Creek between Byron Creek bridge and multi use corridor	С	Yes	\$411,000
BA022	Bangalow	Construct 45m of new shared path (including bridge) across Byron Creek between Bangalow Showgrounds and sports fields	С	Yes	\$3,206,600
BA023	Bangalow	Construct 125m of new shared path on southern side of Bangalow Road west of Ballina Road. Construct new crossing on the southern leg of the Byron Bay Road/Ballina Road intersection	С	Partial	\$103,800

Works Package ID	Location	Description	Priority	Works in PAMP?	Estimated Cost
BA026	Bangalow	Construct 760m of new shared path on northern side of Lismore Road between Rifle Range Road and Deacon Street. Construct new crossing on the western leg of the Lismore Road/Granuaille Road intersection and the southern leg of the Lismore Road/Robinson Street intersection.	В	Partial	\$552,700
BA027	Bangalow	Construct new crossing on Rifle Range Road south of intersection with Raftons Road	С	No	\$45,000